THENCE, WITH THE SOUTHEAST RIGHT-OF-WAY LINE OF SAID TOWN SQUARE AVENUE, SAME BEING THE NORTHWEST LINES OF SAID LOT 1B-4 FOR THE FOLLOWING THEE (3) COURSES AND DISTANCES:										
<ol> <li>N 46' 44' 19" E, A DISTANCE OF 21.55 FEET TO A 1/2 INCH IRON ROD WITH YELLOW PLASTIC CAP STAMPED 'KERR 4502' FOUND;</li> <li>WITH A CURVE TO THE LEFT, HAVING A RADIUS OF 460.10 FEET, AN ARC LENGTH OF 144.90 FEET, A DELTA ANGLE OF 18'02'39", AND A CHORD WHICH BEARS N 37' 34' 14" E, A DISTANCE OF 144.30 FEET TO A 1/2 INCH IRON ROD WITH YELLOW PLASTIC CAP STAMPED 'KERR 4502' FOUND;</li> <li>N 28' 32' 54" E, A DISTANCE OF 242.17 FEET TO A 1/2 INCH IRON ROD WITH YELLOW PLASTIC CAP STAMPED 'KERR 4502' FOUND IN THE SOUTHEAST RIGHT-OF-WAY LINE OF SAID TOWN SQUARE DRIVE, BEING A NORTH CORNER OF SAID LOT 1B-4, SAME BEING THE WEST CORNER OF LOT 1B-2R, BLOCK 1 OF THE REPLAT OF HIGHLAND HILLS SUBDIVISION (15550/275 OPRBCT);</li> </ol>										
THENCE, WITH A NORTHEAST LINE OF SAID LOT 1B-4, SAME BEING THE SOUTHWEST LINES OF SAID LOT 1B-2R, AND LOT 1B-5, BLOCK 1 OF THE REPLAT FILED IN VOLUME 15836, PAGE 80 (OPRBCT), S 50° 55' 18" E, A DISTANCE OF 281.97 FEET TO A 1/2 INCH IRON ROD FOUND FOR AN INTERIOR CORNER OF SAID LOT 1B-4, SAME BEING A SOUTH CORNER OF SAID LOT 1B-5;										
THENCE,	WITH THE CO	OMMON LINES	S OF SAID LO	DT 1B-4 AND SAID	B-5 FOR THE FOLLOWING	THREE (3) COURSES	AND DISTANCE	S:		
<ol> <li>N 86° 59' 27" E, A DISTANCE OF 14.13 FEET TO A POINT FOR CORNER FALLING WITHIN A 4" X 4" WOOD FENCE POST FOUND;</li> <li>N 39° 04' 47" E, A DISTANCE OF 182.00 FEET TO A POINT FOR CORNER FALLING WITHIN A 4" X 4" WOOD FENCE POST FOUND;</li> <li>S 43° 25' 43" E, A DISTANCE OF 190.39 FEET TO A 1/2 INCH IRON ROD WITH YELLOW PLASTIC CAP STAMPED 'KERR 4502' FOUND FOR AN INTERIOR CORNER OF SAID LOT 1B-4, SAME BEING A SOUTH CORNER OF SAID LOT 1B-5;</li> </ol>										
THENCE, WITH A NORTHWEST LINE OF SAID LOT 1B-4, SAME BEING THE SOUTHEAST LINE OF SAID LOT 1B-5 AND SAID 'RESERVE TRACT A', N 43° 08' 14" E, PASSING A 1/2 INCH IRON ROD WITH YELLOW PLASTIC CAP STAMPED 'GESSNER' FOUND AT A DISTANCE OF 91.18 FEET, BEING THE SOUTH COMMON CORNER OF SAID LOT 1B-5 AND SAID 'RESERVE TRACT A', CONTINUING ON FOR A TOTAL DISTANCE OF 129.62 FEET TO THE POINT OF BEGINNING AND CONTAINING 8.196 ACRES OF LAND, MORE OR LESS.										
	CURVE TABLE									
C	CURVE #	LENGTH	RADIUS	DELTA	CHORD DIRECTION	CHORD LENGTH	TANGENT			
	01	444.002	400.40'	4.01 0.02 7.07	0 77° 74' 00" W	444.70'	77.05'			

	CURVE TABLE								
CURVE #	LENGTH	RADIUS	DELTA	CHORD DIRECTION	CHORD LENGTH	TANGENT			
C1	144.90'	460.10'	18°02'39"	S 37° 34' 06" W	144.30'	73.05'			
C2	24.87'	200.00'	7°07'30"	S 46° 57' 34" E	24.85'	12.45'			
С3	64.88'	260.85'	14° 15' 00"	S 43° 23' 49" E	64.71'	32.61'			
C4	24.87'	200.00'	7°07'30"	S 39° 50' 04" E	24.85'	12.45'			
C5	38.61'	19.02'	116° 17' 12"	N 79°44'47"E	32.32'	30.62'			
C6	8.29'	25.00'	18° 59' 55"	N 34° 49' 06" E	8.25'	4.18'			
C7	83.71'	201.82'	23* 45' 54"	N 32°21'31"E	83.11'	42.47'			
C8	74.51'	195.02'	21° 53' 23"	N 31°20'52"E	74.06'	37.71'			
C9	27.26'	130.01'	12°00'55"	N 48° 19' 32" E	27.22'	13.68'			
C10	26.27'	15.00'	100° 19' 13"	N 3° 58' 42" E	23.04'	17.98'			

37.37'

73.86'

C11 | 74.15' | 240.03' | 17' 42' 03" | N 38' 09' 24" W

THENCE, WITH THE NORTHEAST RIGHT-OF-WAY LINE OF SAID HIGHPOINT DRIVE, SAME BEING THE SOUTHWEST LINES OF SAID LOT 1-A AND SAID LOT 1B-4 FOR THE FOLLOWING SEVEN (7) COURSES AND DISTANCES:
1) N 43* 23' 42" W, A DISTANCE OF 85.86 FEET TO A 1/2 INCH IRON ROD WITH BLUE PLASTIC CAP STAMPED 'KERR SURVEYING' FOUND:
2) WITH A CURVE TO THE RIGHT, HAVING A RADIUS OF 200.00 FEET, AN ARC LENGTH OF 24.87 FEET, A DELTA ANGLE OF 7'07'30", AND A CHORD WHICH BEARS N 39' 49' 57" W, A DISTANCE OF 24.85 FEET TO A 1/2 INCH IRON ROD WITH BLUE PLASTIC CAP STAMPED 'KERR SURVEYING' FOUND:
3) N 36' 16' 12" W, A DISTANCE OF 96.03 FEET TO A 1/2 INCH IRON ROD WITH BLUE PLASTIC CAP STAMPED 'KERR SURVEYING' FOUND;
4) WITH A CURVE TO THE LEFT, HAVING A RADIUS OF 260.86 FEET, AN ARC LENGTH OF 64.88 FEET, A DELTA ANGLE OF 14'15'00", AND A CHORD WHICH BEARS N 43' 23' 42" W, A DISTANCE OF 64.71 FEET TO A 1/2 INCH IRON ROD WITH BLUE PLASTIC CAP STAMPED 'KERR SURVEYING' FOUND:
5) N 50° 31' 12" W, A DISTANCE OF 96.03 FEET TO A 1/2 INCH IRON ROD WITH BLUE PLASTIC CAP STAMPED 'KERR SURVEYING' FOUND;
6) WITH A CURVE TO THE RIGHT, HAVING A RADIUS OF 200.00 FEET, AN ARC LENGTH OF 24.87 FEET, A DELTA ANGLE OF 7'07'30", AND A CHORD WHICH BEARS N 46" 57' 27" W, A DISTANCE OF 24.85 FEET TO A 1/2 INCH IRON ROD WITH BLUE PLASTIC CAP STAMPED 'KERR SURVEYING' FOUND:
7) N 43° 23' 42" W, PASSING A 1/2 INCH IRON ROD WITH YELLOW PLASTIC CAP STAMPED 'GESSNER' FOUND AT A DISTANCE OF 73.94 FEET, BEING THE WEST COMMON CORNER OF SAID LOTS 1B-4 AND LOT 1-A, CONTINUING ON FOR A TOTAL DISTANCE OF 239.82 FEET TO A POINT FOR CORNER IN THE EAST INTERSECTION OF SAID HIGHPOINT DRIVE AND TOWN SQUARE AVENUE (CALLED 60' WIDE RIGHT-OF-WAY, 12771/207 OPRBCT), BEING THE WEST CORNER OF SAID LOT 1B-4, FROM WHICH AN 'X' FOUND IN CONCRETE BEARS S 27' 47' 08" W, A DISTANCE OF 0.42 FEET;
THENCE, WITH THE SOUTHEAST RIGHT-OF-WAY LINE OF SAID TOWN SQUARE AVENUE, SAME BEING THE NORTHWEST LINES OF SAID LOT 1B-4 FOR THE FOLLOWING THEE (3) COURSES AND DISTANCES:
1) N 46' 44' 19" E, A DISTANCE OF 21.55 FEET TO A 1/2 INCH IRON ROD WITH YELLOW PLASTIC CAP STAMPED 'KERR 4502' FOUND;

23'45'54", AND A CHORD WHICH BEARS S 32' 21' 39" W, A DISTANCE OF 83.11 FEET TO A 1/2 INCH IRON ROD WITH YELLOW PLASTIC CAP STAMPED 'GESSNER' FOUND: S 44' 19' 11" W. PASSING A 1/2 INCH IRON ROD WITH YELLOW PLASTIC CAP STAMPED 'GESSNER' FOUND DISTANCE 210.13 FEET TO A 1/2 INCH IRON ROD WITH PLASTIC CAP STAMPED 'RPLS 6047' FOUND: 8) WITH A CURVE TO THE LEFT, HAVING A RADIUS OF 25.00 FEET, AN ARC LENGTH OF 8.29 FEET, A DELTA ANGLE OF 18 59 55" AND A CHORD WHICH BEARS S 34" 49' 14" W, A DISTANCE OF 8.25 FEET TO A 1/2 INCH IRON ROD WITH YELLOW PLASTIC CAP STAMPED 'GESSNER' FOUND; 9) S 25 19' 16" W, A DISTANCE OF 63.55 FEET TO A 1/2 INCH IRON ROD WITH BLUE PLASTIC CAP STAMPED 'KERR SURVEYING' FOUND IN THE NORTH INTERSECTION OF SAID HILLPOINT DRIVE AND HIGHPOINT DRIVE (VARIABLE WIDTH RIGHT-OF-WAY, 12771/207 OPRBCT), SAME BEING THE SOUTH CORNER OF SAID LOT 1-A, FROM WHICH CITY OF BRYAN MONUMENT 'GPS-121'

BEARS N 63' 43' 46" E, A DISTANCE OF 3,212.02 FEET;

21'53'23", AND A CHORD WHICH BEARS S 31' 20' 59" W, A DISTANCE OF 74.06 FEET TO A 1/2 INCH IRON ROD WITH YELLOW PLASTIC CAP STAMPED 'GESSNER' FOUND: 5) S 20' 26' 02" W. A DISTANCE OF 63.56 FEET TO A 1/2 INCH IRON ROD WITH YELLOW PLASTIC CAP STAMPED 'GESSNER' 6) WITH A CURVE TO THE RIGHT, HAVING A RADIUS OF 201.82 FEET, AN ARC LENGTH OF 83.71 FEET, A DELTA ANGLE OF 44.65 FEET, BEING THE EAST COMMON CORNER OF SAID LOTS 1B-4 AND LOT 1-A, CONTINUING ON FOR A TOTAL DISTANCE OF

THENCE, WITH THE NORTHWEST RIGHT-OF-WAY LINE OF SAID HILLPOINT DRIVE, SAME BEING THE SOUTHEAST LINES OF SAID LOT 1B-4 AND SAID LOT 1-A FOR THE FOLLOWING NINE (9) COURSES AND DISTANCES: 1) S 54" 18' 47" W, A DISTANCE OF 142.64 FEET TO A 1/2 INCH IRON ROD WITH YELLOW PLASTIC CAP STAMPED 'GESSNER' 2) WITH A CURVE TO THE LEFT, HAVING A RADIUS OF 130.01 FEET, AN ARC LENGTH OF 27.26 FEET, A DELTA ANGLE OF 12'00'55", AND A CHORD WHICH BEARS S 48' 19' 39" W, A DISTANCE OF 27.22 FEET TO A 1/2 INCH IRON ROD WITH YELLOW PLASTIC CAP STAMPED 'GESSNER' FOUND: 3) S 42" 17' 18" W, A DISTANCE OF 80.14 FEET TO A 1/2 INCH IRON ROD WITH YELLOW PLASTIC CAP STAMPED 'GESSNER'

4) WITH A CURVE TO THE LEFT. HAVING A RADIUS OF 195.02 FEFT. AN ARC LENGTH OF 74.51 FEFT. A DELTA ANGLE OF

3) WITH A CURVE TO THE RIGHT, HAVING A RADIUS OF 15.00 FEET, AN ARC LENGTH OF 26.27 FEET, A DELTA ANGLE OF 100°19'13", AND A CHORD WHICH BEARS S 03° 58' 49" W, A DISTANCE OF 23.04 FEET TO A 1/2 INCH IRON ROD WITH YELLOW PLASTIC CAP STAMPED 'GESSNER' FOUND IN THE WEST INTERSECTION OF SAID WILDFLOWER DRIVE AND HILLPOINT DRIVE (CALLED 60' WIDE RIGHT-OF-WAY, 11704/137 OPRBCT), SAME BEING A SOUTHEAST LINE OF SAID LOT 1B-4;

PLASTIC CAP STAMPED 'GESSNER' FOUND; 2) S 46' 58' 27" E, A DISTANCE OF 104.71 FEET TO AN 'X' FOUND IN CONCRETE:

(465/35 DRBCT); THENCE, WITH THE SOUTHWEST RIGHT-OF-WAY LINE OF SAID WILDFLOWER DRIVE, SAME BEING THE NORTHEAST LINES OF SAID LOT 1B-4 FOR THE FOLLOWING THREE (3) COURSES AND DISTANCES: 1) WITH A CURVE TO THE LEFT, HAVING A RADIUS OF 240.03 FEET, AN ARC LENGTH OF 74.15 FEET, A DELTA ANGLE OF 17'42'03", AND A CHORD WHICH BEARS S 38' 09' 16" E, A DISTANCE OF 73.86 FEET TO A 1/2 INCH IRON ROD WITH YELLOW

PARTICULARLY DESCRIBED BY METES AND BOUNDS AS FOLLOWS

BEGINNING AT A 1/2 INCH IRON ROD WITH YELLOW PLASTIC CAP STAMPED 'GESSNER' FOUND IN THE SOUTHWEST RIGHT-OF-WAY LINE OF WILDFLOWER DRIVE (VARIABLE WIDTH RIGHT-OF-WAY, 465/35 DRBCT AND 11704/137 OPRBCT), BEING A NORTH CORNER

OF SAID LOT 1B-4, SAME BEING IN THE SOUTHEAST LINE OF THE REMAINDER OF 'RESERVE TRACT A' OF BRIARCREST RIDGE

A FIELD NOTES DESCRIPTION OF 8.196 ACRES IN THE JOHN AUSTIN LEAGUE SURVEY, ABSTRACT 2, IN BRAZOS COUNTY, TEXAS, BEING ALL OF LOT 1B-4, BLOCK 1 OF THE REPLAT OF HIGHLAND HILLS SUBDIVISION, PHASE II, FILED IN VOLUME 15550, PAGE 275 OF THE OFFICIAL PUBLIC RECORDS OF BRAZOS COUNTY, TEXAS (OPRBCT), AND ALL OF LOT 1-A, BLOCK 1 OF THE AMENDING PLAT OF HIGHLAND HILLS SUBDIVISION, PHASE 2, FILED IN VOLUME 11999, PAGE 235 (OPRBCT); SAID 8.196 ACRES BEING MORE

BRYAN, BRAZOS COUNTY, TEXAS

JOHN AUSTIN LEAGUE SURVEY, ABSTRACT 2

PARCEL INFORMATION FOR BLOCK 1

AREA (ACRES

0.0741

0.0590

0.0774

0.0896

0.0533

0.0533

0.0533

0.0533

0.0533

0.0531

0.0489

0.0635

AREA (SF)

3227.08

2568.59

3370.46

3902.76

2323.08

2323.08

2323.08

2323.09

2323.09

2313.67

2129.46

2765.04

LOT L

1A-R1

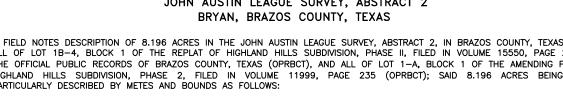
4

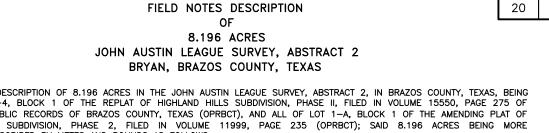
5

10

11

12





18

PARCEL INFORMATION FOR BLOCK 2

AREA (ACRES)

0.0709

0.0488

0.0488

0.0488

0.0488

0.0488

0.1042

0.0812

0.0602

0.0590

0.0587

0.0591

0.1179

0.1047

0.0588

0.0588

0.0588

0.0588

0.1161

AREA (SF)

3087.51

2125.00

2125.00

2125.00

2125.00

2125.00

4540.13

3539.17

2621.53

2571.39

2555.39

2573.39

5133.79

4560.34

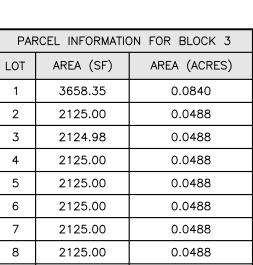
2559.50

2559.49

2559.48

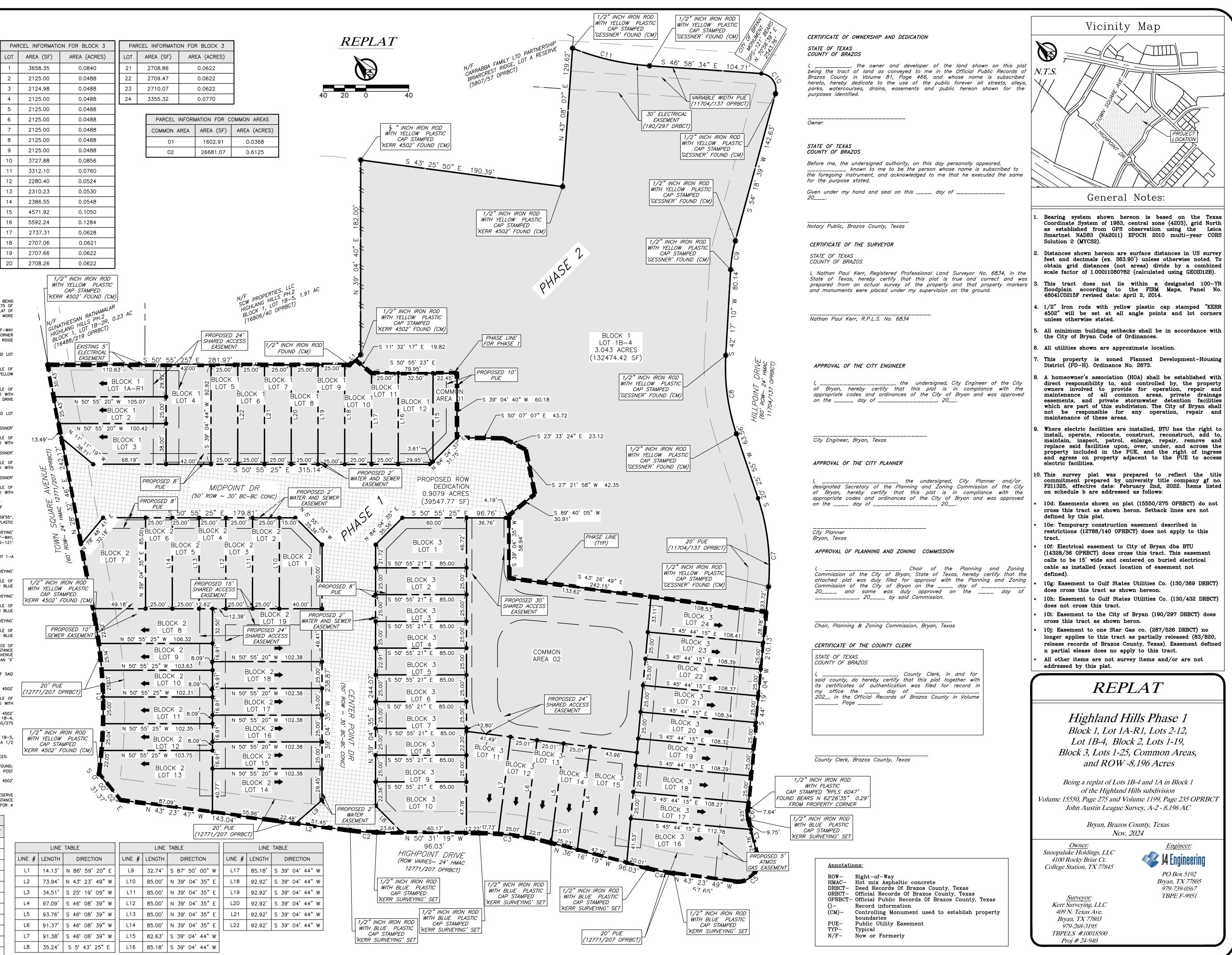
2559.47

5058.68



PAF	PARCEL INFORMATION FOR BLOCK 3							
LOT	AREA (SF)	AREA (ACRES)						
21	2708.86	0.0622						
22	2709.47	0.0622						
23	2710.07	0.0622						
24	3355.32	0.0770						
	LOT 21 22 23	LOT         AREA (SF)           21         2708.86           22         2709.47           23         2710.07						

PARCEL INFORM	MATION FOR C	оммом
COMMON AREA	AREA (SF)	AREA
01	1602.91	C
02	26681.07	C



LINE TABLE				LINE TABLE					
LINE #	LENGTH	DIRECTION		LINE #	LENGTH	DIRECTION		LINE #	L
L1	14.13'	N 86° 59' 20" E		L9	32.74'	S 87° 50' 00" W		L17	
L2	73.94'	N 43° 23' 49" W		L10	85.00'	N 39°04'35"E		L18	
L3	34.51'	S 25 19'09"W		L11	85.00'	N 39°04'35"E		L19	
L4	97.09'	S 46 08 39 W		L12	85.00'	N 39°04'35"E		L20	
L5	93.76'	S 46 08 39 W		L13	85.00'	N 39°04'35"E		L21	
L6	91.37'	S 46 08 39 W		L14	85.00'	N 39°04'35"E		L22	
L7	91.38'	S 46 08 39 W		L15	82.63'	S 39° 04' 44" W			
L8	35.24'	S 5° 43' 25" E		L16	85.18'	S 39° 04' 44" W			